
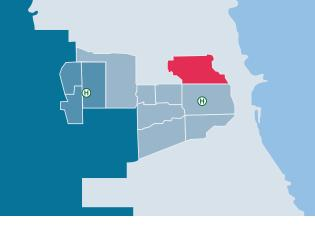
RUSH UNIVERSITY MEDICAL CENTER

Community Snapshot: West Town





West Town



West Town, three miles northwest of the Loop, is "best understood as an amalgam of several distinct neighborhoods" that includes Humboldt Park, Noble Square, Ukrainian Village and Wicker Park. In the late 19th century, West Town was home to immigrants from Germany, Scandinavia, Poland, Russia, Italy and Ukraine. Later, the community attracted immigrants from Puerto Rico and Mexico, and in the 1970s the African-American population increased.

Wicker Park and Bucktown became popular with artists and students in the late 20th century. As restaurants, bars and shops proliferated and parts of the neighborhood began to gentrify, rising real estate costs displaced many lower-income residents to neighborhoods north and west. Community organizations such as the West Town Community Alliance and the Greater West Town Community Development Project (GWTP) focus on ensuring that all residents have a voice in the neighborhood, are able to remain there and can take advantage of educational and economic opportunities.



HIC survey participants asked how common violence is in their community: 39% said "extremely" or "very."



Who lives here?

- 84,559 people live in West Town. The average household size is 2.2 people, compared to an average Chicago household size of 2.6 people.²
- West Town is more densely populated than Chicago overall, with a population per square mile of 18,479.7 people compared to 11,841.8 people per square mile in Chicago.³
- Between 2000 and 2010, West Town's population decreased by 6.3%, similar to population change in Chicago overall, where the population decreased by 6.9% during the same period.⁴



West Town at left, Chicago at right

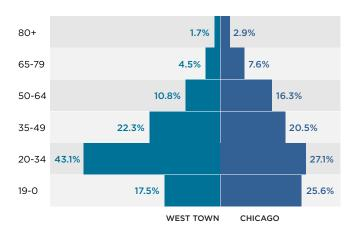
RACE AND ETHNICITY⁵

A majority of the population of West Town is white.

Other Asian 3.9% 5.7% Hispanic/ 28.4% 28.7% Latino White 57.8% 32.1% Black 31.9% 7.7% WEST TOWN CHICAGO

AGE⁶

The population of West Town is slightly younger than the city of Chicago average, with a median age of **31.7** as compared to the citywide average of **33.3.**



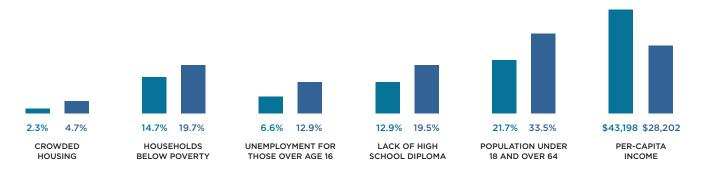
HIC survey participants asked how they rate their overall community as a healthy place to live: 73.15% said "excellent/good."



What are the potential barriers to good health?

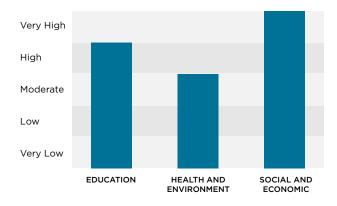
HARDSHIP INDEX7

West Town's hardship index is 10, based on the following statistics (West Town at left, Chicago at right):



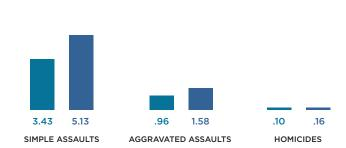
CHILD OPPORTUNITY INDEX⁸

The Child Opportunity Index (COI) assigns a "high" ranking to West Town's educational opportunities; "moderate" to health and environmental opportunities; and "very high" to social and economic opportunities. This gives the neighborhood an overall COI ranking of "very high."



CRIME⁹

West Town is in the lowest quartile of communities served by Rush for its rate of crimes against people, including simple assault, aggravated assault and homicide.



NUMBER REPORTED PER 1,000 RESIDENTS, 2013

West Town at left, Chicago at right

LACK OF HEALTH INSURANCE¹⁰

West Town residents have health insurance at a slightly higher rate than residents of the rest of the city and residents of the U.S. overall. Chicago's percentage of people without insurance is significantly higher than the percentage in the U.S., which is 13.3% of the population.



PERCENTAGE OF PEOPLE UNINSURED

HIC survey participants asked whether they had not sought medical care due to cost anytime in the past 12 months: 70.8% said "no."

What is the impact of the barriers?

YEARS OF POTENTIAL LIFE LOST¹²

West Town ranks **63**rd among Chicago's 77 neighborhoods in total number of years of potential life lost annually. Annual years of potential life lost per 100,000 residents aged 75 and younger due to selected causes of death: **5,249**.



YEARS OF POTENTIAL LIFE LOST PER 100,000 RESIDENTS

West Town at left, Chicago at right

What resources make life better?

COMMUNITY ASSETS

Some of West Town's community assets include the following:

Hospitals

Norwegian American Hospital

Presence Saints Mary and Elizabeth Medical Center, St. Mary Campus and St. Elizabeth Campus

Public parks

Bertha Honore Palmer Park

Bickerdike Square Park

Humboldt Park

Pulaski Park

Smith Park

Snowberry Playlot Park

Superior Playlot Park

Wicker Park

Western Park

Community-based health centers

ACCESS at Anixter Center

CommunityHealth

Erie Division Street - Erie Family Health Center

Erie West Town - Erie Family Health Center

Nazareth Family Health Center

PCC Walk-In Wellness Center at Norwegian American

PCC West Town Family Health Center

PrimeCare Community Health Center - West Town

Pro Health Medical Center

School-based health centers

Erie Clemente Wildcats School-Based Health Center Erie De Diego Health Center

_

CHA housing

Lidia Pucinska Apartments

Grocery stores

Jewel-Osco

Mariano's

Childcare centers

Casa Central CSC Child Development Center

Centro Infantil Consuelo Lee Corretjer

Erie Community Center

Erie Neighborhood House D.C. Program

Onward Neighborhood House

The Nicholson School

Nursing facilities

Center Home for Hispanic Elderly

Presence Saints Mary and Elizabeth Medical Center

Winston Manor CNV and Nursing

Mental health center

Norwegian American Hospital

Presence Saints Mary and Elizabeth Medical Center

University

Resurrection University

Pharmacies

CVS

Walgreens

Schools

Burr, Chopin, Columbus, De Diego, Mitchell, Talcott (Public, PK-8)

Drummond, Lasalle II (Magnet, PK-8)

Pritzker (Regional Gifted Center, PK-8)

Sabin (Magnet, K-8)

Ucan Academy (Special Education, 1-12)

Esperanza (Special Education, 3-12)

Clemente, Wells (Public, 9-12)

Chicago Arts (Contract, 9-12)

Magic Johnson-Humboldt Park (Citywide, 9-12)

Wolcott School (Special Education, 9-12)

Neighborhood organizations

Greater West Town Community Development Project West Town Community Alliance

ENDNOTES

- $^{1}\,www.encyclopedia.chicago history.org/pages/1342.html.$
- ² MetroPulse Community Data Snapshot, West Town, www.cmap.illinois.gov/.
- $^3\ www.governing.com/gov-data/population-density-land-area-cities-map.html.$
- $^{\rm 4}$ MetroPulse Community Data Snapshot, West Town.
- ⁵ MetroPulse Community Data Snapshot, West Town.
- $^{\rm 6}$ MetroPulse Community Data Snapshot, West Town.
- $^{7}\,data.cityofchicago.org/Health-Human-Services/hardship-index/792q-4jtu.$
- 8 www.diversitydatakids.org/data/childopportunitymap/3310/chicago-joliet-naperville.
- $^9~{\rm www.chicagohealthatlas.org/place/west_town}.$
- $^{\rm 10}$ www.chicagohealthatlas.org/place/west_town.
- $^{\rm 11}$ www.cdc.gov/nchs/fastats/health-insurance.htm.
- $^{12}\ data. city of chicago. org/Health-Human-Services/Public-Health-Statistics-Selected-underlying-cause/j6cj-r444.$